

NEIGHBOURHOOD PROFILE - VICTORIA-FRASERVIEW

Victoria-Fraserview slopes up from the Fraser River to 41st Avenue in Southeastern Vancouver between Knight Street and Vivian Drive. Residential homes dominate the landscape here with several duplexes and low-rise apartments concentrated along the South end. This quiet neighbourhood features an assortment of ethic groceries, imported goods, and international cuisine along Victoria Drive - and is also within reasonable driving distance to Richmond and Burnaby.

Many grassy fields and playgrounds can be found in Victoria-Fraserview. There are also two beautiful trails in the area that offer residents a generous slice of nature - one around the perimeter of the nearby Fraserview Golf Course and the other along the river's shore at Gladstone Park.




7 PARKS
5 PLAYGROUNDS
1 DOG PARK
PARKS

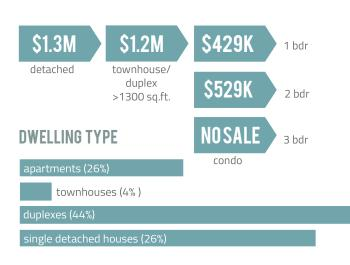




HOUSING

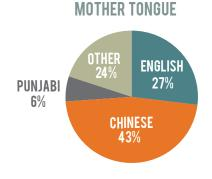


MEDIAN SOLD PRICE



DEMOGRAPHICS





AGE GROUPS

19 and under (18%)
20-39 (27%)
40-64 (35%)

65 and over (20%

MEDIAN HOUSEHOLD INCOME

\$68,126





PUBLIC SCHOOLS









hoto from www.raphaelarazi.com





Photo from wwwroyallepage.ca